


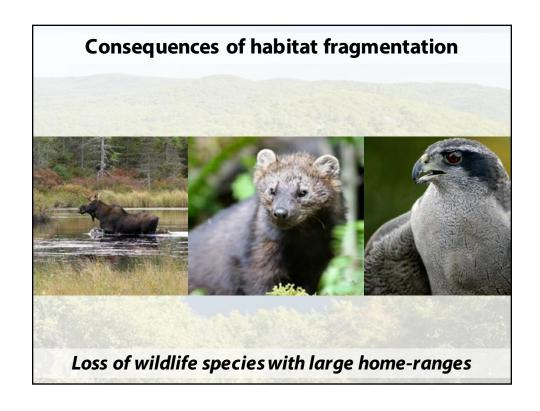







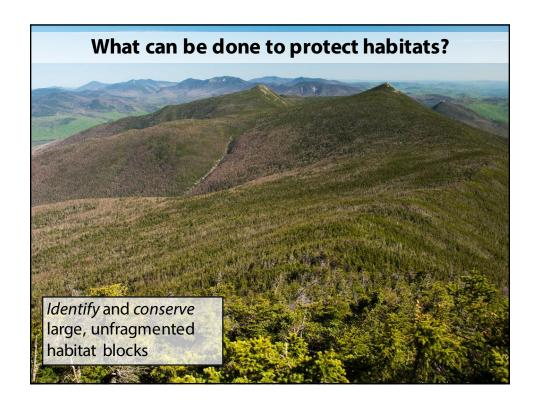
Habitat Block Size Requirements for Wildlife in Maine					
Tier 5	Tier 4	Tier 3	Tier 2	Tier 1	
1-19 Acres	20-99 Acres	100-499 Acres	500-2500 Acres	Undeveloped	
RACCOON	RACOON	RACOON	RACOON	RACOON	NO STATE OF THE PARTY OF THE PA
	HARE	HARE	HARE	HARE	
	1			COYOTE	
RODENT	SMALL RODENT	SMALL RODENT	SMALL RODENT	SMALL RODENT	1000 1000 1000 100 100 100 100 100 100
	PORCUPINE	PORCUPINE	PORCUPINE	PORCUPINE	第一次,但是一个一个一个一个一个一个一个一个一个一个一个一个一个一个一个一个一个一个一个
	PUNCUPINE	PUNCUPINE	PUNCUPINE	BOBCAT	
COTTONTAIL	COTTONTAIL	COTTONTAIL	COTTONTAIL	COTTONTAIL	A (1
	BEAVER	BEAVER	BEAVER	BEAVER	As the size of a
SQUIRREL	SQUIRREL	SQUIRREL	SQUIRREL	SQUIRREL	7 to the Size of a
	WEASEL	WEASEL	WEASEL	WEASEL	halitan blank
	11.01.01.0	MINK	MINK	MINK	habitat block
	1			FISHER	
	WOODCHUCK	WOODCHUCK	WOODCHUCK	WOODCHUCK	
		DEER	DEER	DEER	decreases,
MUSKRAT	MUSKRAT	MUSKRAT	MUSKRAT	MUSKRAT	
	- C.	100000000000000000000000000000000000000	MOOSE	MOOSE	
RED FOX	RED FOX	RED FOX	RED FOX	RED FOX	1 (1) (1) (1) (1) (1) (1) (1) (1) (1) (1
SONGBIRDS	SONGBIRDS	SONGBIRDS	SONGBIRDS	SONGBIRDS	
		SHARP-SHINNED	SHARP-	SHARP-SHINNED	the number of the
		HAWK	SHINNED HAWK	HAWK	the number of the
	ONUME	OWNER	BALD EAGLE	BALD EAGLE	
SKUNK	SKUNK	SKUNK COOPER'S HAWK	SKUNK COOPER'S	SKUNK COOPER'S	ana sia saumana sta d
		COUPERSHAWK	HAWK	HAWK	species supported
	+	HARRIER	HARRIER	HARRIER	The state of the s
	+	BROAD-WINGED	BROAD-	BROAD-WINGED	by the habitat block
		HAWK	WINGED HAWK	HAWK	by the habitat block
		KESTREL	KESTREL	KESTREL	THE RESERVE OF THE PARTY OF THE
		HORNED OWL	HORNED OWL	HORNED OWL	declines
		BARRED OWL	BARRED OWL	BARRED OWL	uecines
		OSPREY	OSPREY	OSPREY	
		TURKEY	TURKEY	TURKEY	
		VULTURE	VULTURE	VULTURE	
		TURKEY	TURKEY	TURKEY	
MOST REPTILES	MOST REPTILES	REPTILES	REPTILES	REPTILES	
	GARTER SNAKE	GARTER SNAKE	GARTER SNAKE	GARTER SNAKE	
	RING-NECKED	RING-NECKED	RING-NECKED	RING-NECKED	
	SNAKE	SNAKE	SNAKE	SNAKE	
MOST AMPHIBIANS	MOST AMPHIBIANS	MOST AMPHIBIANS	AMPHIBIANS	AMPHIBIANS	
		WOOD FROG	WOOD FROG	WOOD FROG	



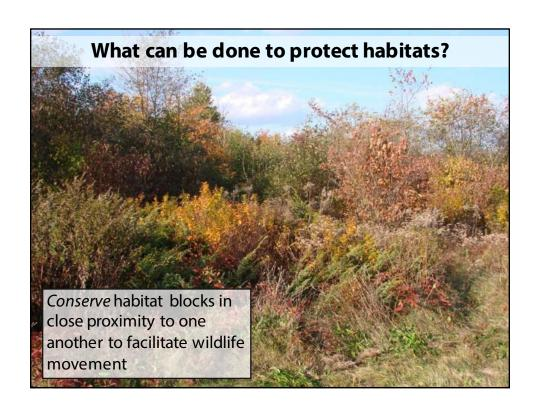




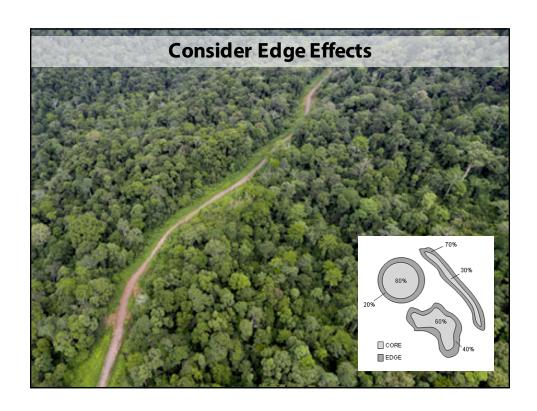


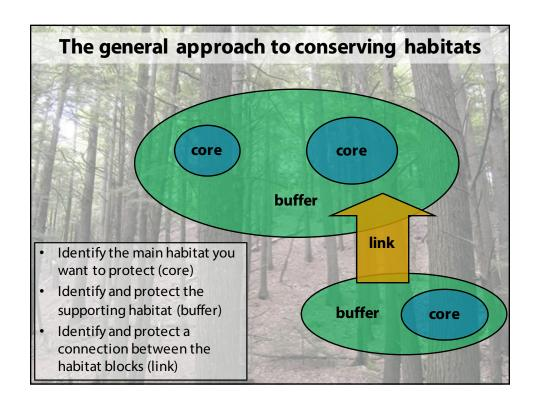





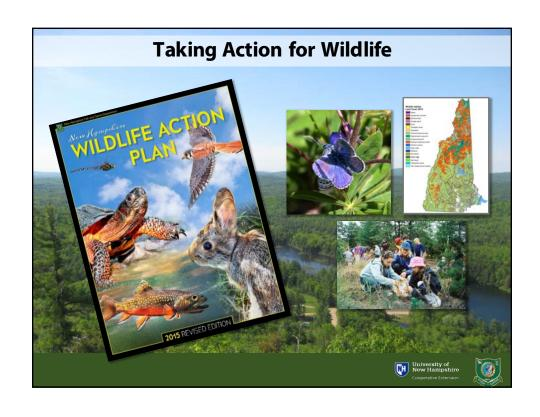




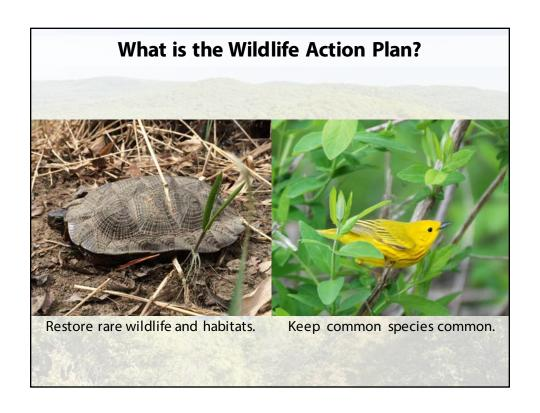
















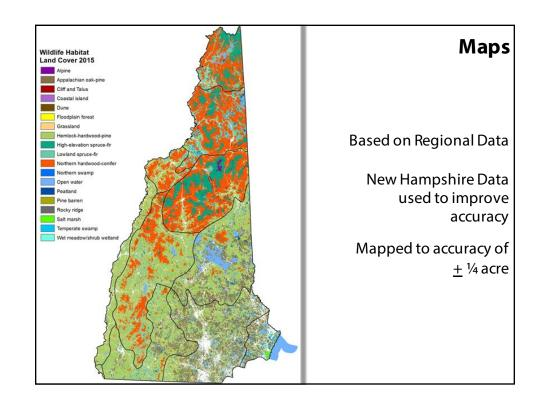


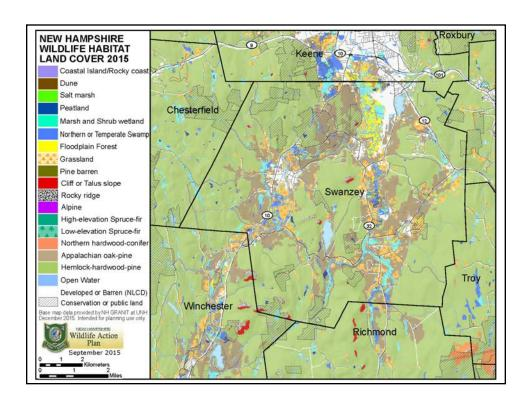


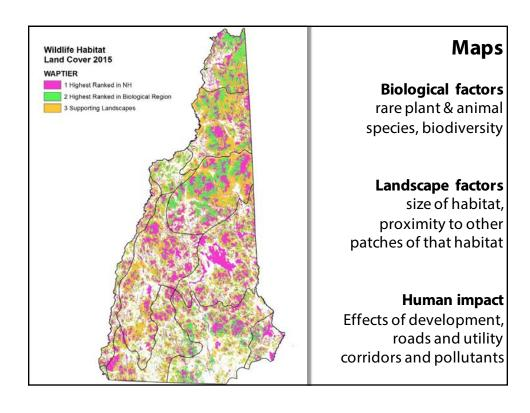


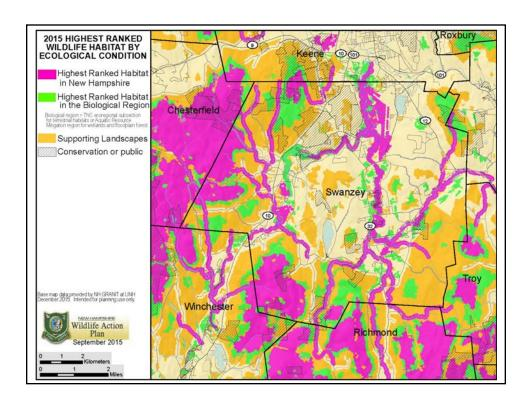




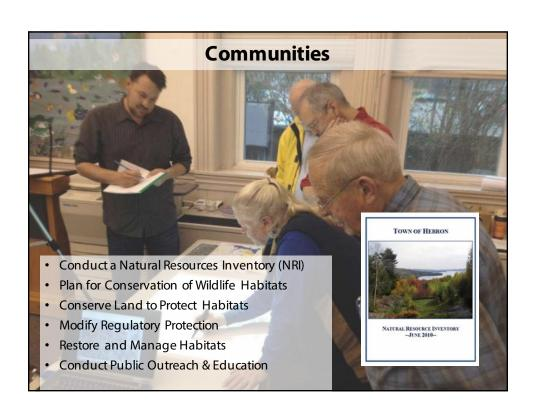




















. Read the Executive Summary These documents are awaiting approval by the US Fish and Wildlife Service.

Introduction, Table of Contents, Acknowledgements and other front pieces Chapter 1: Public Participation » Chapter 2: NH Wildlife and Habitats At Risk How NH Choses SGCN , Chapter 3: NH Wildlife Habitat Conditions , Using the Wildlife Action Plan Maps Chapter 4: Wildlife Risk Asses Chapter 4 includes: » Residential and Commercial Development » Agriculture and Aquaculture » Energy Production and Mining , Transportation and Service Corridors » Biological Resource Use Human Intrusions and Disturbance Natural System Modifications > Invasive and Other Problematic Species and Genes Pollution » Climate Change and Severe Weather Chapter 5: Conservation Actions , Chapter 6: Monitoring, Performance Evaluation, and Adaptive Management , Chapter 7: Implementation Wildlife Action Plan Appendices (all files in PDF 25 format) A: Species Profiles Birds » Reptiles









